The World of Kythera Trails














Rigas Zafeiriou Consultant (Med

Consultant (MedINA)
Programmes Manager (KIPA)
Manger (Kythera Trails)

Jan 14, 2021









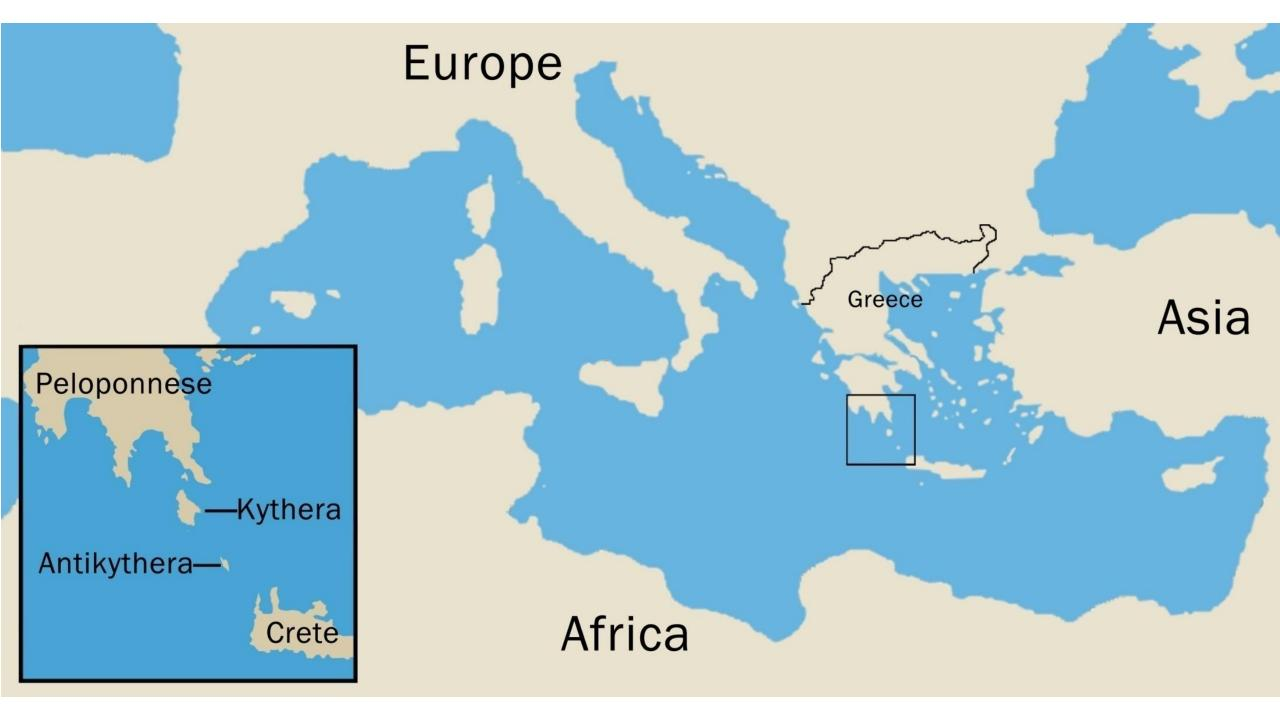


May 13, 2017






"Kythera is one of the last untouched islands of the Mediterranean Sea"





"At the crossroads of three seas, between mainland Greece and Crete, Kythera is a hidden island jewel"







"...an unspoilt wonder, away from the masses"






"just pure bliss - no sweating crowds, no chain stores, no cruise ships"



"Kythera is a unique mélange of influences being the gateway between eastern & central Mediterranean"





"an immersive experience, hiking through diverse landscapes"







"an island of living traditions"



"eat honest local food"



"savour the real Mediterranean culinary culture"



HIKE KYTHERA



OHIKING

KYTHERA TRAILS



"By hiking on Kythera, you support heritage conservation, small businesses and the local community protecting the island"

Kythera Trails is the official trail network of Kythera Island It is a programme run by the following 4 organizations

HIKE.EXPLORE.EXPERIENCE




Lead organization:













Our Mission

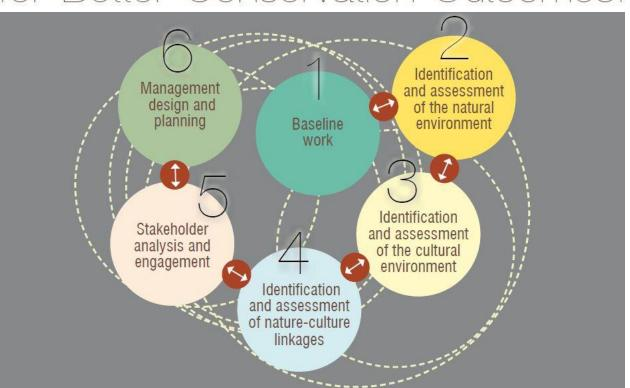
"is to develop an integrated model of sustainable tourism on Kythera and Antikythera islands that will

- → provide meaningful experiences to visitors & residents
- → contribute to the prosperity of the local community
- → enhance the islands' natural & cultural heritage."



THE INCREATE APPROACH

on Integrating Culture and Nature for Better Conservation Outcomes:





"our programme applies an innovative & collaborative approach, integrating culture and nature"





"Trail design and implementation of high technical expertise, based on the old traditional trails of Kythera"





"We carry out an ethnographic study to save local knowledge for storytelling along the trails"







"Two first Trails in Europe certified with the Green Flag for Sustainable Management"





"The first Via Ferrata in a small Greek island"



"follow the 'iron trail',
a combination of
canyoning, climbing &
hiking, to experience
safely the hidden world
of Kakia Lagada gorge"









"our local community is supporting and celebrating trails & hiking, on the footsteps of their ancestors"






! NbS Water - Restoration ! of traditional micro-dams

Why Micro-dams?

- Green infrastructure
- Support biodiversity
- Support farming
- Support wildlife, especially migrating birds
- Recharge the aquifer
- Affordable, small-scale, simple solution
- Local cultural values
- Fully integrated in the trails network
- Stories to visitors via an android app & website













How can you reach *Kythera?*



By plane

30 minutes from Athens (daily, depending on season)



By ferry

- 7 hours from Piraeus (Athens)
- 1 hour from Neapoli (daily)
- 3 hours from Gythio (Peloponnese)
- 4 hours from Kissamos (Crete)
- 1.5 hours from Antikythera Island







"combine your visit to
Kythera with your
adventures in southern
Peloponnese or western
Crete – yet Kythera can be
your standalone multiday
destination with so many
unique areas to discover"





11 Trails of 100 km in total

1 Via Ferrata

278 km² is the size of Kythera, boasting:

65 villages

60+ beaches

Countless places of interest & secret spots



When to hike on Kythera?

"All year round, yet Spring & Autumn are the ideal seasons"







Trail M41 [4.7 km, 2h30'] 'The Valley of the Watermills"



Trail M49 'The Valley of the Watermills"



"An open air museum of culture & nature with 23 watermills, waterfalls and a medieval fort. Probably Kythera's most iconic village square with the big plane tree and the local kafenio for food & drinks"





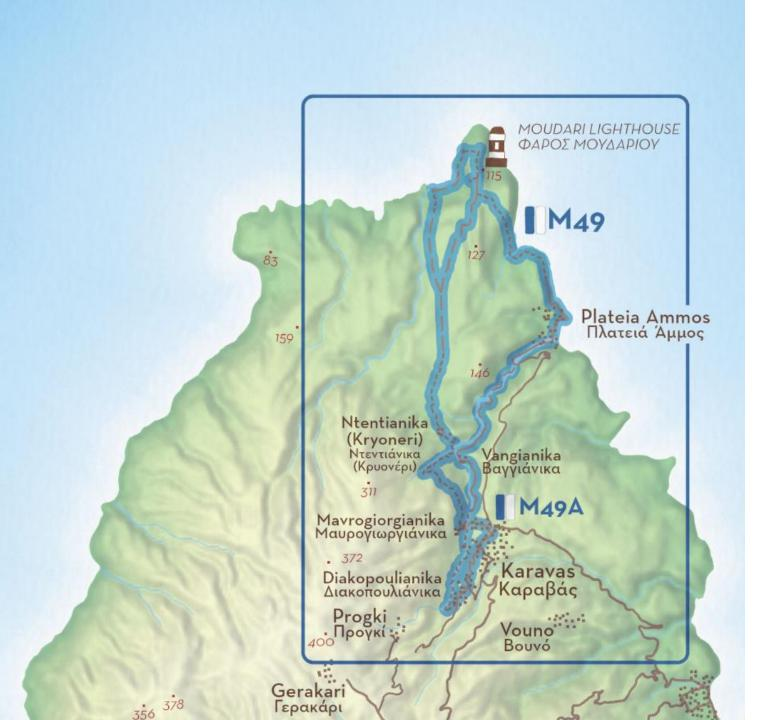
Trails M31 & M44
[9.1 km, 4h30' & 8.8km, 3h45']
'Medieval Kythera'

"Conquer the medieval capital of Kythera. Walk through authentic villages, protected for their architecture"





Trails M31 & M44 'Medieval Kythera'





Trails M49 & M49A
[11,5 km, 5h30' & 2,7 km, 1h30']


Kythera North

'Nature In Contrast'



Trails M49 & M49A Kythera North 'Nature In Contrast'







Trails M49 & M49A Kythera North 'Nature In Contrast'

"From the lush green valley of Karavas...."






Trails M49 & M49A Kythera North 'Nature In Contrast'

"... to the dry seascapes of Moudari, where one of the most iconic lighthouses of Greece stands"

"Welcome to the world of Kythera Trails

HIKE.EXPLORE.EXPERIENCE



KYTHERA TRAILS



