### Ancient seas, glaciers and waterfalls: the geologic history of the Niagara Escarpment

#### Dr. Carolyn H. Eyles & Rebecca Lee School of Geography & Earth Sciences McMaster University

Glacial Sedimentology Research Lab



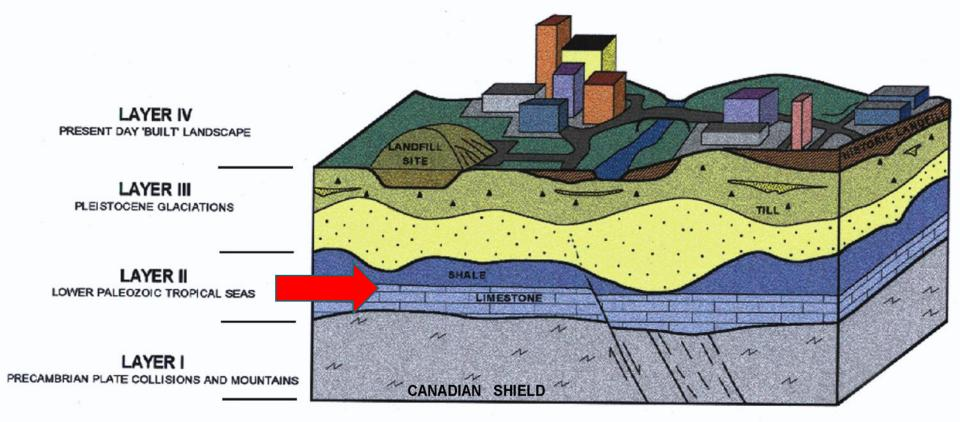
#### Geology of the Niagara Escarpment

- Formation of escarpment rocks in ancient tropical seas
- Creation of the escarpment by glacial and fluvial erosion
- Processes affecting the escarpment today

Glacial Sedimentology Research Lab



### Geology of Ontario



Glacial Sedimentology Research Lab

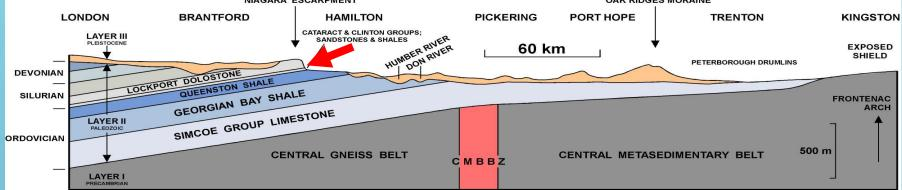


#### Paleozoic Sedimentary Rocks

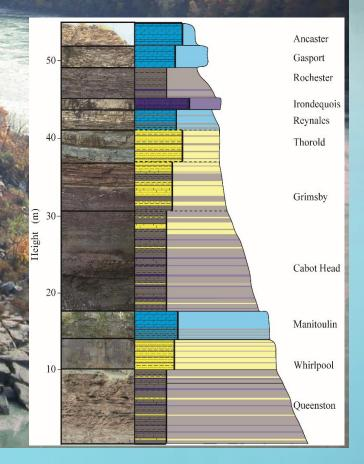
- Deposited 600-350 million years ago
- Cover older Precambrian rocks of the North American craton (Canadian Shield) across much of southern Ontario



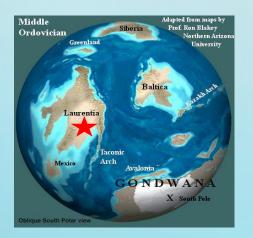


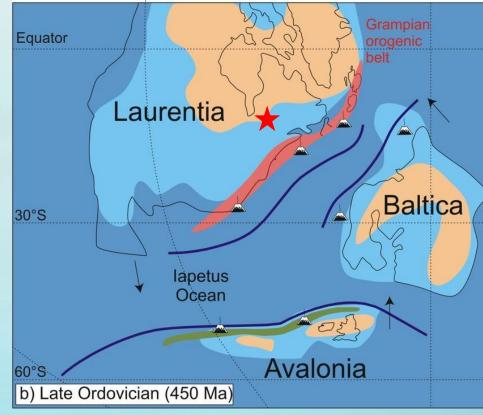


Rocks of the Niagara Escarpment accumulated as sediments in shallow seas that covered much of the North American continent (Laurentia) during the Paleozoic (~ 450 – 420 Ma)

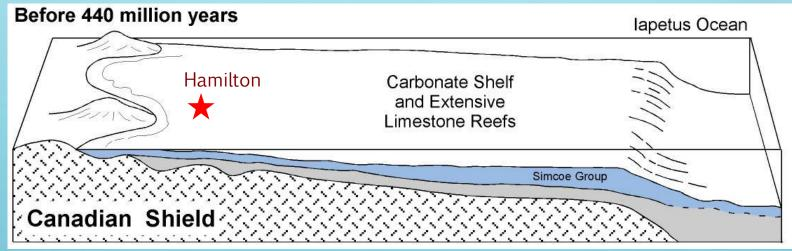


- Before about 440 million years ago, carbonate reefs thrived in a tropical ocean that covered the area
- Now form limestones of the Simcoe Group



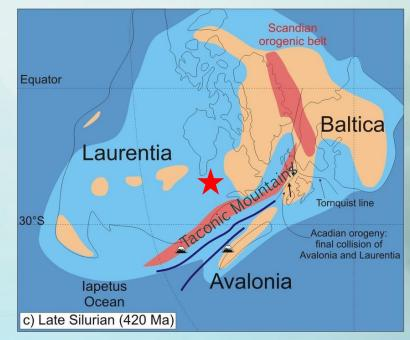


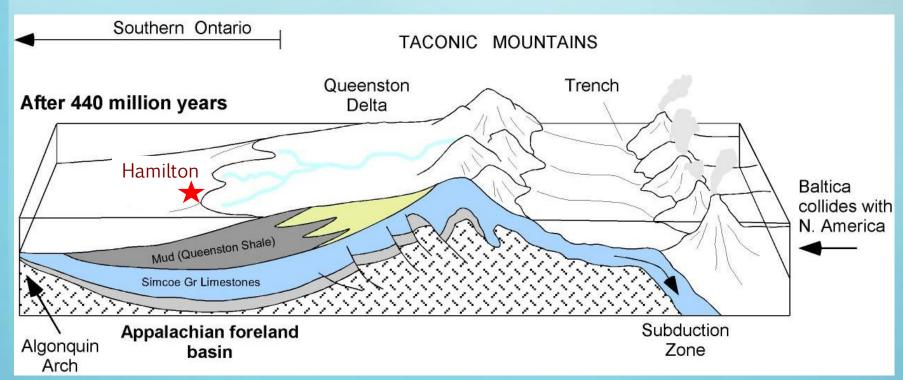
#### Note: Baltica moving toward Laurentia



Baltica collides with Laurentia and forms the Taconic Mountains


An inland sea forms to the west Sediments from the eroding mountains form an extensive muddy delta (Queenston Delta)

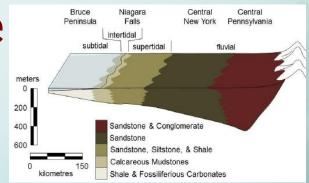


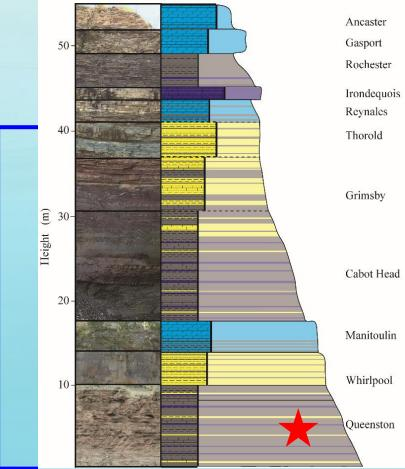


#### Queenston Clastic Wedge

- Queenston clastic wedge is recorded in the Niagara Escarpment by:
  - Queenston shale, Whirlpool sandstone, Grimsby shale, Thorold sandstone








## Queenston Shale – deposition on a muddy delta

- Red and grey shales with interbeds of siltstone, limestone and sandstone
- Well exposed at:
  - Devil's Punchbowl (lower)
  - Caledon Badlands
  - Big Bay





https://upload.wikimedia.org/wikipedia/commons/thumb/4/4a/Cheltenham\_Badlands\_closeup.jpg/1200px-

#### Whirlpool Sandstone:

- Overlying Whirlpool Sandstone formed under higher energy fluvial (river) conditions
  - channelized sandstones, cross beds
- Well exposed at:
  - Niagara Gorge, Devil's Punchbowl





#### Ancient earthquakes?

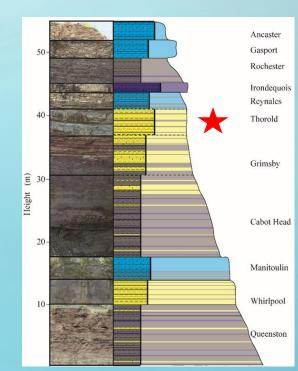
#### Thorold Formation –

- horizon of deformed sandstone pillows
- caused by seismic disturbance of the seafloor

#### Seismite

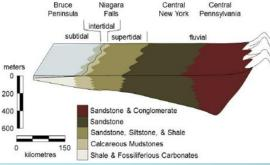
 well exposed at the Jolly Cut, Devil's Punchbowl, Hamilton

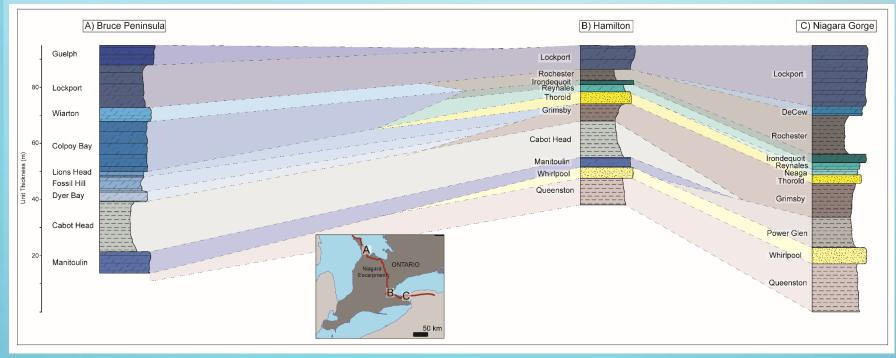




#### Niagara Escarpment: Bruce Peninsula


- Changes from Niagara to Bruce Peninsula
  - less sandstone/mudstone (further away from source of deltaic sediments)
  - limestone units formed in clear, clean water
     (Dyer Bay, Lions Head, Colpoy Bay, Wiarton)
  - Guelph Fm. preserved as cap rock (part of Lockport Group)





# Uplift of Taconic Mountains ceased around 430 Ma

- Sand and muddy sediment no longer supplied
- Clear warm waters carbonate reefs developed



#### Depositional Environments (~430 Ma)

Limestones deposited in shallow (< 10 m) tropical seas

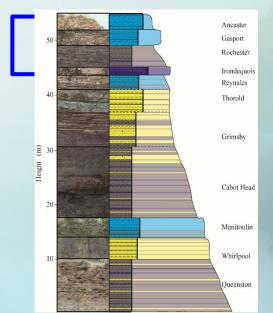
- formed at 0 to 30S latitude; warm climate
- local 'patch reefs' and extensive carbonate platforms



#### Tropical seas...

Recorded in Niagara Escarpment by:

 limestones and dolostones (Lockport, Irondequoit)



some mud deposition
 (Rochester Shale)





# What is the difference between limestone and dolostone?


- Limestone
  - calcium carbonate CaCO<sub>3</sub>
- Dolostone



- calcium magnesium carbonate CaMg(CO<sub>3</sub>)<sub>2</sub>

When limestone changes to dolostone – volume reduction

- vugs (cavities) produced



#### Life in Paleozoic seas








trilobites





#### Crinoids (sea lilies)


- · animals attached to seafloor
- arms gather food particles from water
- stem consists of plates that fall apart when the animal dies **ossicles**



#### Lockport Formation (Cap rock)

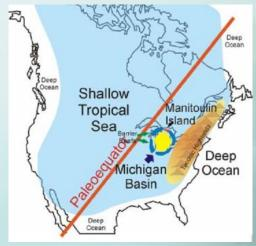
- Two members:
- Ancaster (upper)
  - thin beds
  - highly fractured
  - contains chert nodules

- Gasport (lower)
  - thicker beds
  - fewer fractures
  - less chert
  - (Amabel equivalent)



#### Demise of the Reefs

- By approximately 420 Ma....
  - climate became warmer and more arid
  - sea shallowed exposing reefs reefs died
  - extensive tidal flats or 'sabkhas' formed





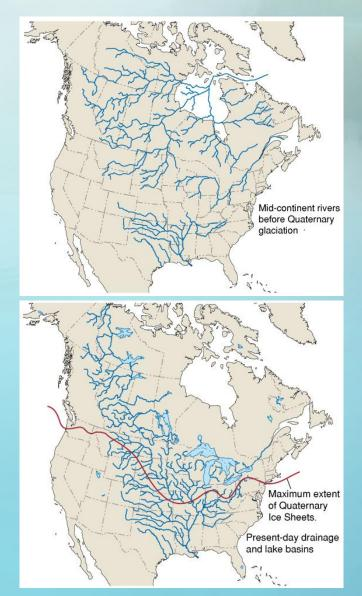
#### This resulted in....salt deposition



### Between ~ 400 Ma and 3 Ma the eastern part of North America was exposed...

- No record of sedimentation
- Erosion of the Paleozoic rocks
  by fluvial processes (e.g. Bell River)
- After ~ 3 Ma
  - by glacial processes





#### Paleozoic rocks dip gently to SW

- Erosion and removal of Paleozoic rocks from northeast to southwest
- Resistant Silurian limestones and dolostones form the Niagara Escarpment

BRANTFORD

QUEENSTON SHALE GEORGIAN BAY SHALE

SIMCOE GROUP LIMESTONE

LONDON

DEVONIAN

SILLIRIA

ORDOVICIAN

AYER II

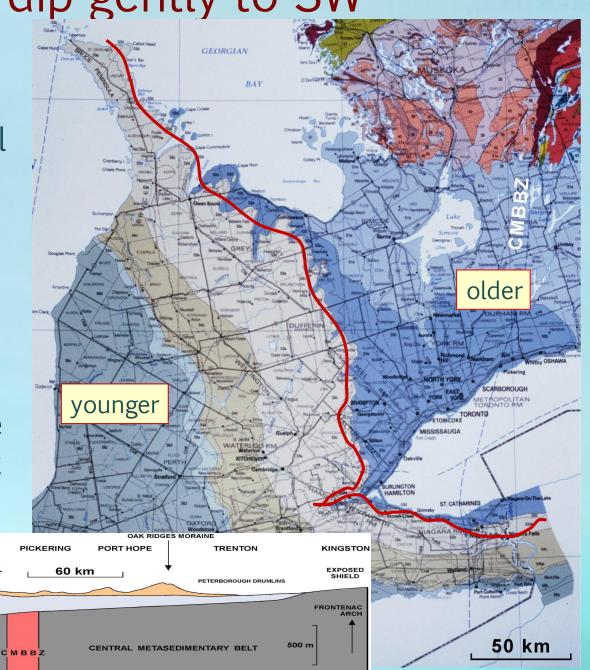
LAYER II

AYER

NIAGARA ESCARPMENT

HAMILTON

CENTRAL GNEISS BELT

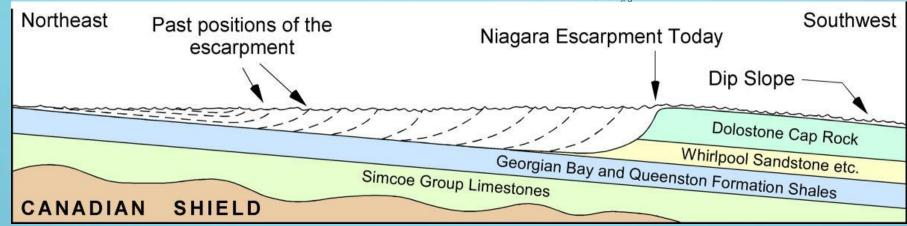


#### Formation of the Niagara Escarpment

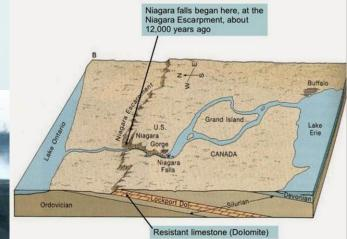
- Erosion of the dipping Paleozoic rocks has created the steep face of the Niagara Escarpment
- Although the rocks are old.... the escarpment as a landform is young!



https://media-cdn.tripadvisor.com/media/photo-s/10/a6/2d/e8/beautiful-view-from-the.ing



#### **Niagara Falls**






CANADA

Similar processes have produced waterfalls and valleys in Hamilton area e.g. Tiffany Falls

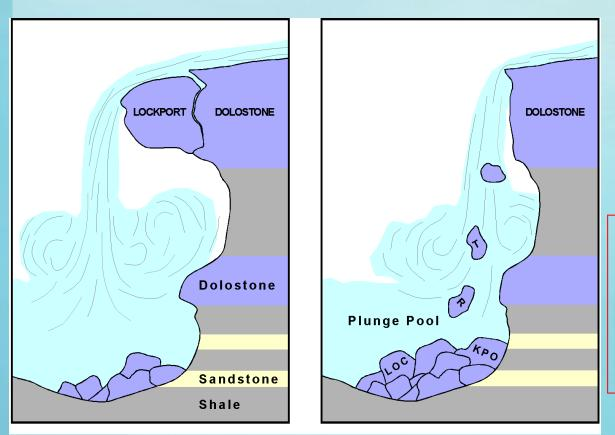
#### Outliers

- Areas of particularly resistant rock
- e.g. Mono Cliffs north of Orangeville, Milton Outlier, Flowerpots
- At Mono escarpment has been cut by a large meltwater channel (Violet Hill Meltwater Channel ~13,000 years ago)
- Outlier of escarpment rocks protected by a resistant cap of Amabel Dolostone (Gasport equivalent)



#### Erosion processes affecting the escarpment...

- Movement of water over escarpment rocks
- Undercutting: Niagara Escarpment has a resistant 'cap rock'
   Lockport Dolostone



More easily eroded rocks below - Rochester Shale

Undercutting causes significant retreat of the falls/ escarpment

# Erosion processes affecting the escarpment.....

- Movement of water through escarpment rocks
  - Summer vegetation growth
  - Winter ice growth
- Freeze-thaw weathering
  - water expands when it freezes in cracks
  - breaks rocks apart
  - loosens blocks from rock face












#### What we don't know....

- How quickly the escarpment is eroding?
- What factors affect erosion processes and rates?
- How processes and rates vary along the escarpment?
- Which areas of the escarpment are most susceptible to erosion?
- Will climate change affect erosion processes and rates?



#### Ancaste Gasport **Rochester Shale** Irondequois Reynales MATLINE CO. Thorold Grimsby **Cabot Head** Manitoulin The effect of lithology on erosion processes & rates

# What we are studying.....




#### What we are studying...

 How factures in the rock affect erosion processes and rates







#### What we are studying.....

• The impact of vegetation on erosion processes and rates








#### Outcomes...

- Better understanding of geological history of the escarpment
- Better understanding of processes affecting escarpment today
- Identification of areas of 'high risk'
- Identification of mitigation measures







### Most importantly....

- Provide information to public (in collaboration with BTC and APGO Education Foundation)
  - Create Virtual Field Trips
  - Create Geotrails
  - www.geoscienceinfo.com
- We need your help:
  - Information/questions about interesting/unusual geological features along the trail
  - Photos of any collapse features or anything looking unstable (with location)
  - Older photographs showing changes along the trail
  - Please apply to Citizen Science (mcroll@brucetrail.org)



#### APGO education foundation





### THANK YOU

### Questions?

#### Karst in Beaver Valley

- Karst is a product of the dissolution of carbonate bedrock by acidic rainwater
- Karst map of southern Ontario http://www.geologyontario.mndm.gov.on.ca/mndmfiles/pub/data/imaging/GRS005//karst-map.pdf

(Banks & Brunton, 2017)

